HA FILE # 80.13

A HERPETOLOGICAL SURVEY OF THE MANASQUAN RIVER FLOOD PLAIN IN THE VICINITY OF THE PROPOSED OAK GLEN RESERVOIR SYSTEM PROJECT

SUBMITTED SEPTEMBER 13, 1980

TO

NEW JERSEY DEPARTMENT OF ENVIRONMENTAL PROTECTION, DIVISION OF WATER RESOURCES P.O. BOX CN-029, TRENTON, NEW JERSEY 08625

ΒY

.

ROBERT T. ZAPPALORTI, EXECUTIVE DIRECTOR HERPETOLOGICAL ASSOCIATES ENVIRONMENTAL CONSULTANTS

Ŧ

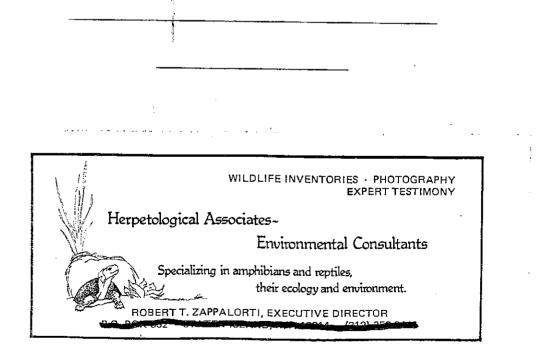
Notice: Certain portions of this document have been redacted in order to protect, and not divulge the exact locations of critical Bog Turtle habitat.

TABLE OF CONTENTS

ITEM

PAGE NUMBER

Abstract	1
Introduction	2
Perspective and Scope	2
Materials and Methods	3
Results of Survey	4
Herpetofauna Collected	
Summary and Recommendations	
Mitigation	8
Figure # 1: Bog Turtles	
Literature Cited	
Appendix # 1: Location Map	
Appendix # 2: Critical Habitat Map	



A Herpetological Survey of the Manasquan River Flood Plain in the Vicinity of the Proposed Oak Glen Reservoir System Project

<u>ABSTRACT</u>

Information was sought by the New Jersey Department of Environmental. Protection, Division of Water Resources, (N.J.D.E.P.) on the status of endangered reptiles and amphibians which may naturally occur on the sites of the proposed Manasquan River Reservoir System Project. Herpetological Associates, (HA) was commissioned by NJDEP to conduct an intensive 25 day field survey of both the dilaire. I site and the larger Oak Glen Storage Reservoir site. The main objectives were to evaluate the proposed sites to see if they were suitable habitat for two of New Jersey's endangered species; the pine barrens treefrog, Hyla andersonii and the bog turtle, <u>Clemmys</u> muhlenbergii. It was determined that the larger Oak Glen Storage Reservoir site was <u>not</u> critical habitat for neither of the above mentioned species, nor were any found on the site. However, the proposed site of the Alleire Inteke B is critical habitat for the endangered bog turtle, Clemmys muhlengergii. HA staff and this author found eight (8) specimens on the proposed site. The marshy, springfed wetlands are prime bog turtle habitat and the gampage would have both short and long-term adverse impacts on the bog turtle population which naturally occurs on the site. This author strongly recommends that an alternative site, either upstream or downstream, be chosen for the Allaire Intake Reservoir which would not cause the permanant destruction of critical habitat for the bog turtle.

INTRODUCTION:

The NJDEP is planning to construct a massive reservoir system in southeastern Monmouth County, New Jersey. It was determined that the Manasquan River is the most feasible source of surface water supply for the region. Such a project would help meet the future water demands in Monmouth and northern Ocean County. NJDEP contracted with the New Jersey Agricultural Experiment Station of Rutgers University to assemble data and prepare a comprehensive environmental impact analysis. While the report which was prepared by Rutgers was quite thorough, in most respects, it did not address the long and short term adverse impacts on endangered or threatened species which may occur on the proposed sites.

PERSPECTIVE AND SCOPE;

Herpetological Associates (HA), an environmental consulting firm based in Staten Island, New York, who specializes in amphibians and reptiles, was commissioned by the NJDEP (Division of Water Resources) to conduct an intensive 25 day field survey in order to determine the following questions:

- 1. Are there endangered or threatened species on the sites?
- 2. If so, are the sites critical habitat or only marginally suitable?
- 3. What alternatives are available to possibly mitigate adverse impacts on the endangered herpitles and/or their critical habitat?

MATERIALS AND METHODS:

HA staff and this author spent 25 days in the field at various times of the year. Field work began on April 19, 1980 and continued throughout the spring and summer until August 10, 1980. We spent about 7 hours a day in the field conducting various phases of the work and data collection. My staff ranged from 2 to 8 persons on a given day. We were in the field at different times as well, because bog turtles are best found during daylight hours in April, May and June. Pine barrens treefrog work can only be done in the evening and nighttime when the males begin their breeding calls in May, June and early July.

We were looking for reptiles and amphibians in general and bog turtles and pine barrens treefrogs in particular. The main objectives of the survey were to walk both proposed reservoir sites and to visually inspect and evaluate the marshy wetlands, fields, wooded areas, river edges and streams to see if they fell into the known habitat criteria for bog turtles and pine barrens treefrogs. This authors particular scope of expertise and past experience uniquely qualify me to make such potential judgements on likely habitats. Revisiting the areas, and eventually finding specimens confirmed the presence of endangered species. Various maps of the study area were consulted, i.e. United States Geological Survey Topographic maps, Hagstrom Street and Road map of Mommouth County, United States Department of Agriculture Soil Survey Maps of the area, and maps provided by the Division of Water Resources.

Bog turtles were found by visually searching the grassy meadows, rivulets and sedge grass tussocks. Once observed, they were captured by hand. Each turtle was weighed, measured and permanently marked with a triangular shaped file. Photographs were taken with a Nikon F, 35 mm camera. All specimens were released at the exact capture site.

Pine barrens treefrogs were sought during their known breeding season. Each study area was walked at night in the hope of hearing the sound of their mating-call. Marginal habitat was observed, but no pine barrens treefrogs were heard calling on either of the proposed reservoir sites. There are old records of this species in southern Monmouth and northern Ocean Counties, Conant and Bailey, (1936).

- 3 -

RESULTS OF THE HERPETOLOGICAL SURVEY

OAK GLEN STORAGE RESERVOIR

The proposed Oak Glen Reservoir would be located in Howell Township, approximately and southwest of Farmingdale near discussed and a southwest of the southwest o . It would have a storage capacity of about 5 billion gallons and water surface area of almost 770 acres at an elevation of 100 feet. It would be an "off-river" facility on the state Brook, which is a tributary to the Manasquan River with a drainage area of about 3.3 square miles. This reservoir would allow water from the Manasquan River to be stored during times of peak flows. The site for the proposed reservoir is mostly open grassy fields which are in various stages of succession. However, there are some heavily wooded areas, especially on the northwestern and southern edges of the site. Additionally, many large trees grow along the edge of Timber Swamp Brook and its tributaries. A few small ponds were noted which probably retain water year-round. Some wet seepage areas were also found which fill with water during heavy rains but dry-up in the summer. The overall area supports many forms of mammals, birds, reptiles and amphibians. HA vigorous field investigation has shown that this larger proposed site for the Oak Glen Reservoir is not critical habitat for neither the bog turtle, <u>Clemmys</u> muhlenbergii, nor the pine barrens treefrog, <u>Hyla</u> andersonii. HA field survey team failed to find any evidence that either species occurs on the site.

AILLAIRE INTAKE RESERVOIR

The proposed Allaire Intake Reservoir would be located in Wall Township, right on the Manasquan River at west of the Garden State Parkway. Its purpose would be to serve as an intake for a proposed raw water treatment plant and subsequently, for a pumping station to store water at the upper Oak Glen Reservoir. This site has a drainage area of about 65 square miles. Its storage capacity would be about 100 million gallons with a water surface area of about 70 acres. It is anticipated that this facility would be capable of yielding 10 million gallons per day directly from the Manasquan River flow. The proposed site is best described as an open marshy,

Notice: Certain portions of this document have been redacted in order to protect, and not divulge the exact locations of critical Bog Turtle habitat.

wetland with typical moisture loving plants and numerous spring-fed streams and rivulets transversing it. There are some large trees growing along the edge of the wet areas and on the dry ground. Large stands of cattail, sedge grass, jewel weed, skunk cabbage and alder were noted. All of which are plants that are often found in bog turtle habitat. A total of 8 bog turtles were captured or observed on the proposed Allaire Intake Reservoir site. Of these 4 were adult females, 3 were hatchlings and one was the empty shell of a dead male. In general, bog turtles are a highly secretive species and difficult to find. Our successful field work has shown that a large colony of bog turtles occurs naturally on the site.

Pine barrens treefrogs were not found on, or in the vicinity of the Allaire Intake Reservoir site. Nighttime searching with the aid of flashlights and listening for mating calls did not produce any specimens. Voice identification is the best way to locate pine barrens treefrogs and HA staff is quite familiar with their call; Conant, (1975). However, none were heard, even on nights when weather conditions were perfect. We did locate breeding colonies of pine barrens treefrogs at 2 locations **Constructions** which is northeast of the proposed projects in Wall Township, Zappalorti, (1979). These were heard calling on warm nights on several occasions, yet none were heard on the sites when checked on the same evening. It is my opinion that the pine barrens treefrog does not breed on either of the proposed reservoir sites. Furthermore, no critical habitat exists on or in the close vicinity of them and no critical habitat would be lost due to the construction of the reservoirs.

HERPETOFAUNA COLLECTED DURING SURVEY:

In addition to the bog turtles found on the Allaire Intake Reservoir site, there were many other species of amphibians and reptiles captured or observed on both sites and/or in the "buffer zone" of the Manasquan River flood plain in Howell and Wall Townships, Monmouth County, New Jersey. The herpitles found were as follows:

- 5 -

<u> AMPHIBIANS - FROGS AND TOADS</u>

COMMON NAME

SCIENTIFIC NAME

CURRENT N.J. CLASSIFICATION

Spadefoot Toad,	<u>Scaphiopus</u> holbrooki	Undetermined
Fowlers Toad,	<u>Bufo w. fowleri</u>	Stable
Spring Peeper,	<u>Hyla crucifer</u>	Stable
Gray Treefrog,	<u>Hyla</u> versicolor	Stable
* Pine Barrens Treefrog,	<u>Hyla</u> andersonii	Endangered
Leopard Frog,	<u>Rana utricularia</u>	Stable
Wood Frog,	Rana sylvatica	Stable
Pickerel Frog,	<u>Rana</u> palustris	Stable
Green Frog,	Rana c. melenota	Stable
Bullfrog,	Rana catesbeiana	Stable

<u>REPTILES - TURTLES</u>

COMMON NAME

SCIENTIFIC NAME

CURRENT N.J. CLASSIFICATION

	Snapping Turtle,	Cł
	Eastern Mud Turtle,	K
	Stinkpot (Musk Turtle),	St
	Eastern Box Turtle,	Τe
	Spotted Turtle,	<u>C1</u>
*	Bog Turtle,	<u>C</u> 1
	Eastern Painted Turtle,	Ch

<u>Chelydra serpentina</u> <u>Kinosternon subrubrum</u> <u>Sternotherus odoratus</u> <u>Terrapene carolina</u> <u>Clemmys guttata</u> <u>Clemmys muhlenbergii</u> <u>Chrysemys picta</u> Stable Stable Stable Stable Undetermined Endangered Stable

<u>REPTILES - LIZARDS</u>

COMMON NAME

SCIENTIFIC NAME

CURRENT N.J. CLASSIFICATION

Northern Fence Lizard,

Sceloporus undulatus

Stable

REPTILES - SNAKES

COMMON NAME

<u>S'CIENTIFIC NAME</u>

CURRENT N.J. CLASSIFICATION

Northern Water Snake,	Nerodia sipedon	Stable
Eastern Garter Snake,	Thamnophis sirtalis	Stable
Ring-neck Snake,	Diadophis punctatus	Stable
Northern Black Racer,	Coluber constrictor	Undetermined
Eastern Milk Snake,	Lampropeltis triangulum	Stable

Note: The classifications used in this commentary are based on those which were published by the New Jersey Department of Environmental Protection in their official list which was prepared by the Endangered and Nongame Species Project, March 29, 1979. Other species may also occur on the sites, but were not found due to their secretive habits.

SUMMARY AND RECOMMENDATIONS:

The bog turtle has rather specific habitat requirements and are not widely distributed as most other species of turtles, Zappalorti, (1976). A typical bog turtle habitat may have the following components:

L.	water		spring-fed	streams	or	seepage-areas.
2		_			-	

2. <u>soil</u> = muddy bottomed, soft substrate.

3. <u>vegetation</u>= sedge grass, sphagnum moss, skunk cabbage, cattail, alder, jewel weed, arrow head, redmaple and other moisture loving plants.

Additional habitat components are also necessary which are poorly understood. It should be noted that the above habitat components are found in many areas throughout New Jersey and most places that fall into this category <u>do not have</u> bog turtles. It seems the above components must be situated nearby a source of permanent, unpolluted water. The Manasquan River, and its tributaries, are a source of water for the bog turtle in southeastern Monmouth County. HA has been conducting field surveys and ecological studies on the bog turtle for three years in the flood plain of the Manasquan River, Zappalorti and Farrell, (1980). We have found evidence of 5 different bog turtle locations within the flood plain, but only 3 of these can be considered "large populations". In the last three years, 2 of the colonies were destroyed, one by the construction of a tennis court, the other by a large housing development. Only 2 of the known bog turtle colonies are on state land of which

It is common knowledge among herpetologists that bog turtles are a shallow-water turtle and are never found in deep streams, ponds or lakes. The flooding of the marshy wetland at the proposed site of the Allaire Intake Reservoir would totally destroy the critical habitat of the bog turtle population that lives there. This would have both short and long-term adverse impacts on the turtles, and the colony would be lost forever. There is no evidence in the literature, or has HA ecological studies shown that displaced bog turtles can recolonize at a nearby suitable habitat once their original habitat is no longer suitable. HA studies have shown, however, that bog turtles have a strong fidelity to their original bog. Most marked turtles that were recaptured were within 100 meters of their last capture and displaced turtles traveled over one half mile back to their original capture site. Bog turtles have a small home-range and the destruction of a marshy wetland that supports a large population of this endangered New Jersey species would indeed be a sad blow to the protection of wildlife in general and the bog turtle in particular.

POSSIBLE MITIGATION:

It is the opinion of this author that the construction of the Oak Glen Storage Reservoir, as planned, <u>would not have</u> any adverse impacts on the bog turtle, <u>Clemmys muhlenbergii</u> or the pine barrens treefrog, <u>Hyla andersonii</u>. None were captured or observed during HA 25 day intensive field survey and it is believed that neither species occurs on the specific site. However, I strongly recommend that an alternative site be chosen for the smaller Allaire Intake Reservoir for the following reasons:

- 8 -

1. There is a population of bog turtles living on the marshy wetland, in the flood plain of the Manasquan River.


2. HA has evidence that the population is of significant size; 8 individuals were captured during HA field investigations of which 4 were gravid females (carrying eggs).

3. It is probable that a suitable site up-river could be used, which would not have adverse impacts on this bog turtle population.

4. This project could serve as a model for future endeavors. With careful field inspections prior to actual construction, critical habitats for threatened and endangered species will not be inadvertently lost due to the installation of dams, reservoirs, highways or sewerage treatment plants that are supported by state and federal funds. It is possible to place the Allaire Intake Reservoir on the Manasquan River. We just have to find an alternative site nearby which has a similar landscape, but would not effect an endangered species.

HA is immediately available to aid the NJDEP in the selection of an alternative site for the Allaire Intake Reservoir.

> Respectfully submitted, Robert T. Joppelotti Robert T. Zappalorti Executive Director Herpetological Associates



A pair of bog turtles, <u>Clemmys</u> <u>muhlenbergii</u>

- 9 -

Anderson, James D., et al. 1978.

A report on the status of endangered reptiles and amphibians of New Jersey. Bull. N.J. Academy of Science, Vol. 23, No. I pp. 26 - 33.

Conant, Roger. 1975.

The Pine Barrens. Bull. of the Medford Historical Society, pp. 17 - 27.

Conant, Roger and Reeve M. Bailey. 1936.

Some herpetological records from Monmouth and Ocean Counties, N.J. Occasional Papers of the Museum of Zoology. University of Michigan, No. 328, pp. 1 - 10.

Doyle, (Bud) Charles. 1978.

Personal communication, HA staff, Monmouth Co. Environmental Agency. Howell, N.J.

Hulmes, Dave and Robert T. Zappalorti. 1980.

An Ecological Study of the Pine Barrens Treefrog, <u>Hyla andersonii</u>, Baird, in southern New Jersey, with Especial Notes on Habitat Description, Part II. Unpublished Manuscript submitted to the NJDEP, Endangered and Nongame Species Project, Vol. # 8, 80.08 pp. 1 - 41.

Zappalorti, Robert T. 1976.

The Amateur Zoologist's Guide to Turtles and Crocodilians. Harrisburg, Pa., Stackpole Books, pp. 122 - 129.

Zappalorti, Robert T. 1979.

An Updated Progress Report on the Distribution and Locality Records of Endangered and Threatened Reptiles and Amphibians in N.J. Special Report to NJDEP, Endangered and Nongame Species Project. Vol. # 10, (Unpublished classified data).

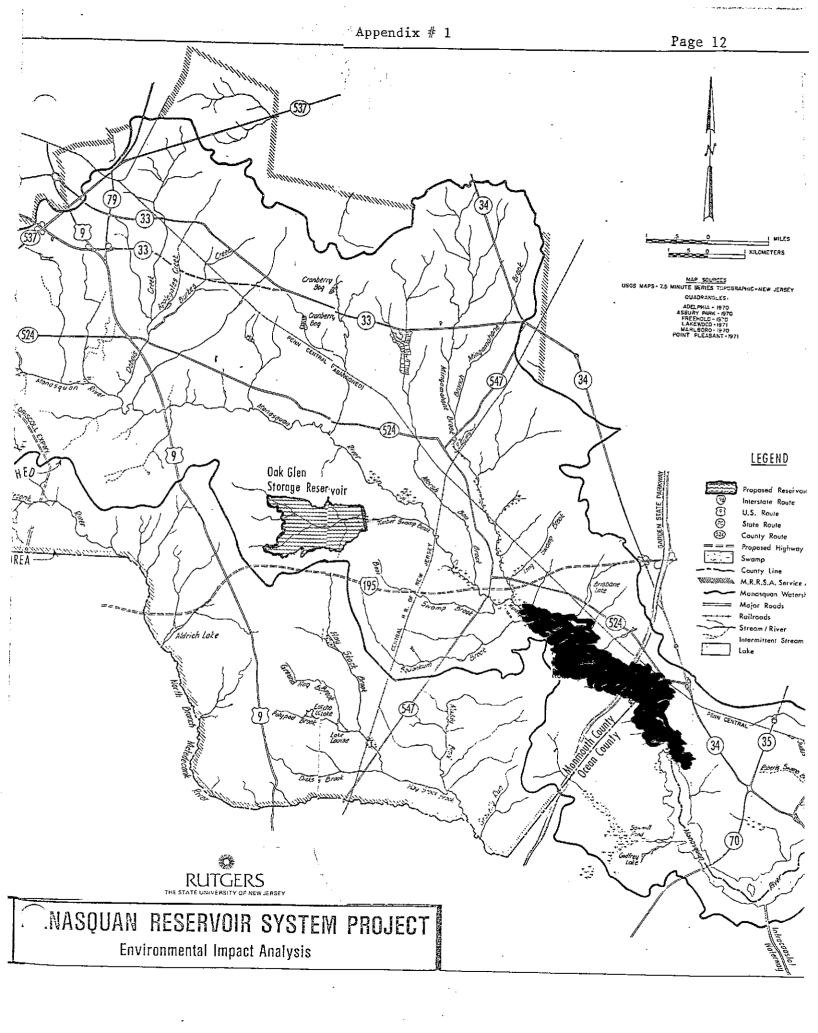
LITERATURE CITED AND OTHER REFERENCES (CONT'D.)

Zappalorti, Robert T. and Raymond F. Farrell. 1980.

An Ecological Study of the Bog Turtle, <u>Clemmys muhlenbergii</u> in New Jersey, Part III. Unpublished Manuscript submitted to the NJDEP, Endangered and Nongame Species Project. Vol. 80.01, Part III. pp. 1 - 18.

See Appendix 1 for area location map of proposed project.

See Appendix 2 for exact capture locations of the bog turtle at the proposed Allaire Intake Reservoir.



Appendix # 2

Page 13



Herpetological Associates-Environmental Consultants

Robert T. Zappalorti, Executive Director - P.O. Box 332-Staten Island, N.Y. 10314

September 22, 1980

Mr. Rocky C. Richards Principal Environmental Engineer Department of Environmental Protection Division of Water Resources P. O. Box CN-029 Trenton, New Jersey 08625

Dear Rocky:

Enclosed please find a copy of my report on the survey which was conducted on the proposed Oak Glen Reservoir site in the Manasquan River area of Monmouth County, New Jersey.

The report speaks for itself. I can only add that Herpetological Associates is immediately available on a contractual basis to help with the selection of an alternative site for the Allaire Intake Reservoir.

If you need any additional information, please do not hesitate to call upon me.

Sincerely,


Robert T. Zappalonti

Robert T. Zappalorti Executive Director

enc. RTZ:po

Specializing in amphibians and reptiles, their ecology and environment.

Bog Turtle Habitat Studies



Bog Turtle drawing courtesy of the National Audubon Society, New York

Herpetological Associates, Inc. Plant and Wildlife Consultants

Corporate Headquarters 575 Toms River Road (Route 571) Jackson, New Jersey 08527 732-833-8600

Pennsylvania Office 110 Brandywine Avenue (Route 322) Downingtown, Pennsylvania 19335 610-518-7690